
© WIDECAST 2007

Sea Turtle Presence		
Loggerhead Turtle (Caretta caretta)	I	
Green Turtle (Chelonia mydas)	N, F	
Leatherback Turtle (Dermochelys coriacea)	N	
Hawksbill Turtle (Eretmochelys imbricata)	N, F	
Kemp's Ridley Turtle (Lepidochelys kempii)	А	
Olive Ridley Turtle (Lepidochelys olivacea)	А	
N = Nesting; F = Foraging; IN = Infrequent Nesting; IF = Infrequent		

Foraging; I = Infrequent (further detail unavailable); A = Absent

National Policy for the Protection of Sea Turtles			
Complete (indefinite) protection	No		
Moratorium (fixed period)	No*		
Prohibition(s) on take	E, N, NF		
Closed season	Yes		
Minimum size limits	Yes		
Maximum size limits	No		
Annual quota	No		
Permits/licenses required	No		
Gear restrictions	Yes		
Area closures (MPA, park, reserve)	Yes		
Reports of exploitation/sale nationally	Yes		
Reports of illegal trade internationally	Yes**		
General public awareness of laws	Yes		
Recent prosecutions or penalties	Yes		
Enforcement considered adequate	No		
Penalties are an adequate deterrent	No		
E = Eggs; N = Nests; NF = Nesting Females; – = Not Applicable; * A Moratorium did exist from 1996 - 2004; ** Rare			



■ Kilometers

24

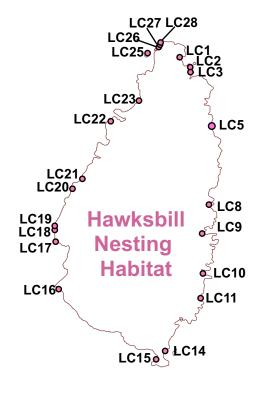
12

6

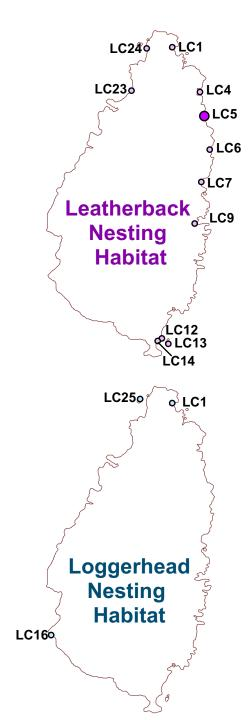
18

A

© WIDECAST 2007







Hawksbill Nesting Habitat

- X Crawls per year
- <25 Crawls per year

Green Nesting Habitat

X Crawls per year

Kilometers

Leatherback Nesting Habitat

- X Crawls per year
- 25-100 Crawls per year

Loggerhead Nesting Habitat

X Crawls per year

218

GSHHS Caribbean Shoreline



0 3.75 7.5 15 22.5 30

© WIDECAST 2007

Threats to Sea Turtles - Nesting				
Killing of Nesting Females by				
Humans	Yes (F)	Increasing especially on Grande Anse Beach		
Killing of Nesting Females by	` ,			
Predators	Yes (R)			
Nest Loss to Predators	Yes (O)			
Nest Loss to Abiotic Factors	Yes (O)	Flood and erosion		
Egg Collection by Humans	Yes (O)			
Harassment Due to Increased				
Human Presence	Yes (O)			
Artificial Lighting	Yes (O)	Frequent on the Northwest Coast		
Pollution	Yes (U)	Siltation/runoff		
		Caused by storms and natural beach movement - also		
Beach Erosion/Accretion	Yes (U)	due to sand mining		
Beach Armouring/Stabilization				
Structures	Yes (O)			
Beach Nourishment	Yes (R)			
Recreational Beach Equipment				
and/or Other Obstacles	Yes (O)			
Mechanized Beach Cleaning	No			
Beach Vehicular Use	Yes (O)			
Sand Mining	Yes (O)			
Exotic (or Loss of Native)				
Vegetation	No			
Livestock Presence on the				
Beach	Yes (R)			
Occurrence Frequency: R = Rare; O = Occasional; F = Frequent; FA = Frequent in one area; U = Unknown				

Threats to Sea Turtles - Foraging/Migration				
Seagrass Degradation	Yes (U)			
Coral Reef Degradation	Yes (U)	Bleaching and siltation		
Fisheries Bycatch	Yes (R)			
Hunting/Poaching	Yes (F)	During the open season; occasional out of season		
Pollution	Yes (U)	Marine debris, siltation, sewage and runoff		
Predators	Yes (U)	Sharks		
Disease/Parasites	Yes (R)			
Harassment Due to Increased				
Human Presence	Yes (O)			
Dredging	No			
Marina and Dock Development	Yes (U)	Increasing		
Boat/Personal Water Craft				
Collisions	Yes (R)			
Power Plant Entrapment	No			
Oil and Gas Exploration,				
Development, Transportation	No			
Entanglement	Yes (R)			
Offshore Artificial Lighting	No			
Occurrence Frequency: R = Rare; O = Occasional; F = Frequent; FA = Frequent in one area; U = Unknown				

© WIDECAST 2007

Beach Identification Codes with Beach Names				
LC1	Cas-en-Bas	LC15	Vieux Fort	
LC2	Anse Commerette	LC16	Anse L'Ivrogne	
LC3	Anse Lapins	LC17	Anse Chastanet	
LC4	Marquis Bay	LC18	Anse Mamin	
LC5	Playa Grande Anse	LC19	Anse Jambon	
LC6	Anse Louvette	LC20	Anse Cochon	
LC7	Fond d'Or	LC21	Anse Galet	
LC8	Dennery	LC22	La Toc	
LC9	Praslin Bay	LC23	Vigie Beach	
LC10	Anse Micoud	LC24	Reduit Beach	
LC11	Anse Ger	LC25	Pigeon Island	
LC12	Point Sable	LC26	Anse Becune	
LC13	Maria Island	LC27	Cariblue	
LC14	Anse de Sables	LC28	Saline Point	